

RIMMEL

RIverine and Marine floating macro litter Monitoring and Modelling of Environmental Loading



JRC exploratory research project

Daniel Gonzalez and Georg Hanke

Institute for Environment and Sustainability daniel.gonzalez@jrc.ec.europa.eu





To do


- Need to quantify litter input for prioritization of measures
- Need to ensure comparability of assessments
- Need to provide harmonized monitoring/quantification methodologies
- Provide overview on different approaches currently under development
- Provide initial dataset











Joint Research Centre



The RIMMEL project will

quantify floating macro-litter loads through rivers to marine waters, by

- collecting existing data,
- developing an European observation network (and beyond!)
- deploying a camera system

and using the resulting data to

 build a statistical inverse model of litter loading based on the characteristics (flows, population, economic factors) of the catchments upstream of the observation points.





Approach

- Analysis of existing publications, report, activities
- Contribution to MSFD Technical Group on Marine Litter, report on Riverine Litter Monitoring
- Investigate plastic material properties and internal river dynamics
- Collection of data through observation network





Visual Observation Monitoring Network

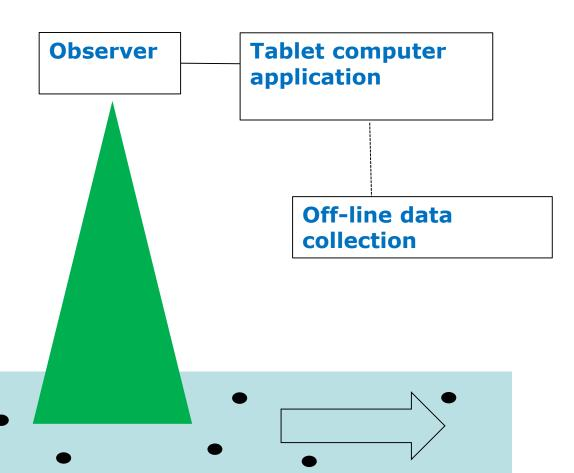
- Development of tablet computer App. based on MSFD litter category list
- Set-up of network through Researchers, MS authorities, River Commissions, NGOs, etc.
- Acquisition of data (+ metadata) under different conditions in the estuaries of rivers
- Collection of riverine litter data in single database compatible with/for later use by MS and RSCs





RiverlitterAPP set-up

- Short term (1 h)
- Frequent




River . •



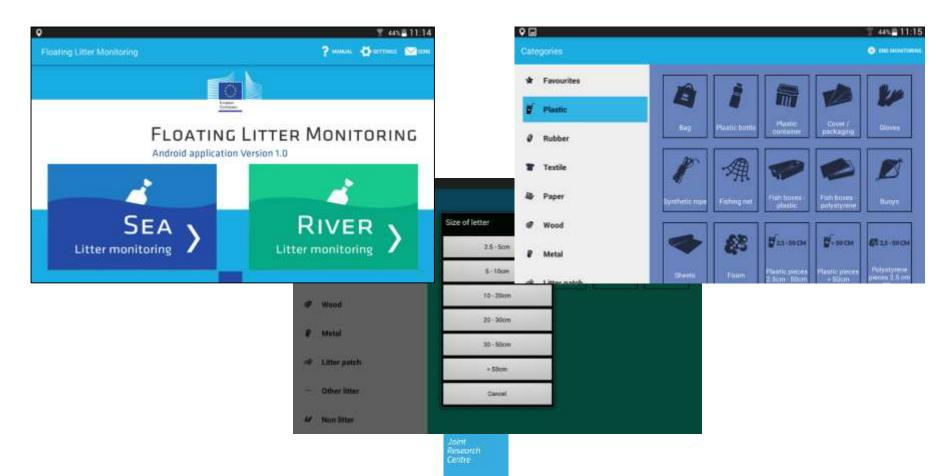


RiverlitterAPP set-up



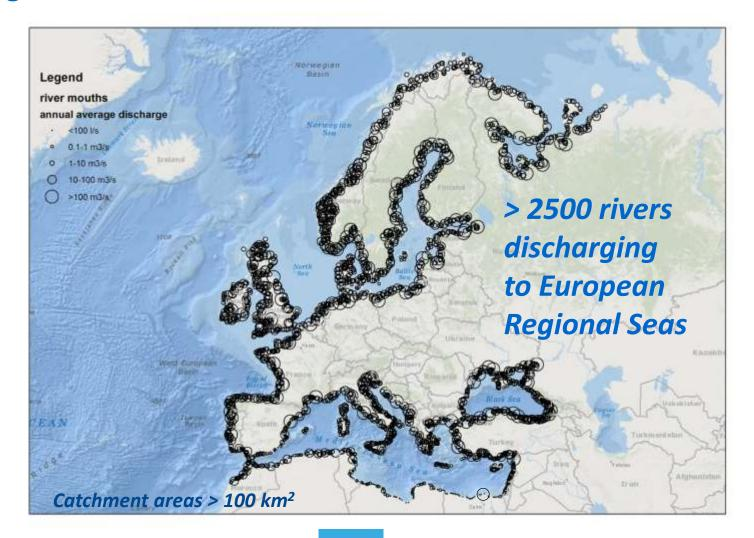


Floating Litter Monitoring – Tablet computer application





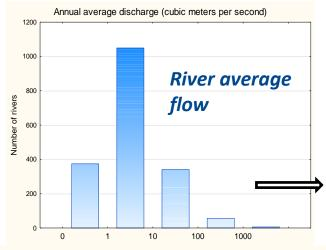
Rivers



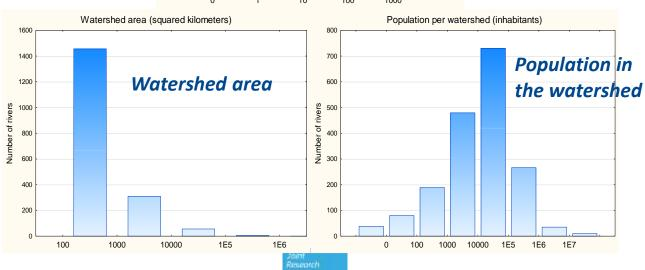


Selection of river monitoring sites

EU MS + Norway > 1700 rivers



11 rivers > 1000 m³/sec 81 rivers > 100 m³/sec






Selection of river monitoring sites

Different rivers!

Different conditions!





Floating Litter Observation Monitoring Network

We invite you to join our International Observation Monitoring Network. Please, contact us to receive further information:

rimmel@jrc.ec.europa.eu

- Table computer App. ready!!
- Preparing database with contact details
- We should cover minimum 1 year data for seasonal variability

The approach:

- Contribution from Researchers,
 MS authorities, River
 Commissions, NGOs ...
- Visual observations of floating macro litter (>2.5 cm) on river water surface
- Monitoring at river/sea boundary (e.g. estuaries) from brigdes ...
- Harmonized approach using the JRC Litter Monitoring App.
- Starting summer 2016 and finishing autumn 2017 (no mandatory frequency monitoring)



Riverlittercam - Autonomous observation system pilot test

- High resolution camera installed over river close to estuary
- Image recognition software for identification of floating items
- Provides long term continuous observation







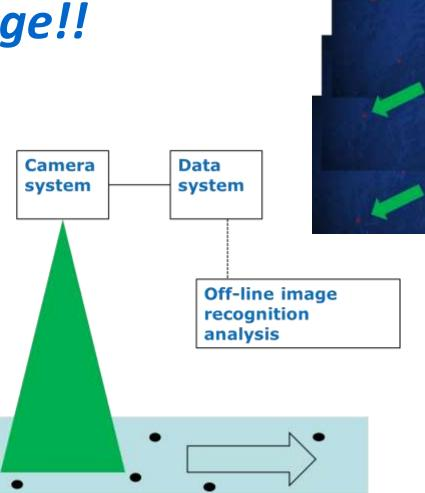
It's a challenge!!

Riverlittercam set-up

Long term

River

Pilot site



Trimble ecognitic

software





Riverine Litter modelling

Combination of litter quantification data with metadata such as

- River flow data
- River properties
- Population data
- Meteorological data,
- Socioeconomic data
- etc...



Derivation of litter fluxes, litter hot spots, link with spatial and other factors



Floating Litter Observation Monitoring Network

We invite you to join our International Observation Monitoring Network. Please, contact us to receive further information:

rimmel@jrc.ec.europa.eu

MSFD Marine Competence Center (MCC) website:

http://mcc.jrc.ec.europa.eu/

